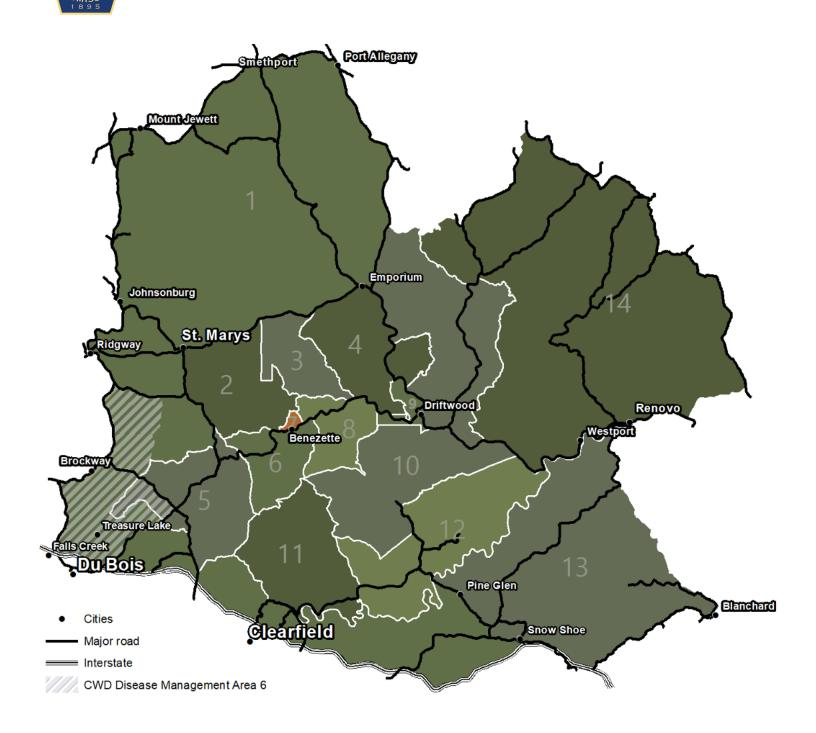
PENNSYLVANIA GAME COMMISSION ELK HUNT ZONES

MAP BOOK 2024-25

ARCHERY SEASON: SEPT. 14-28, 2024 GENERAL SEASON: NOV. 4-9, 2024 LATE SEASON: DEC. 28 - JAN. 4, 2025 (Excluding Sundays)







2024 AVAILABLE LICENSES

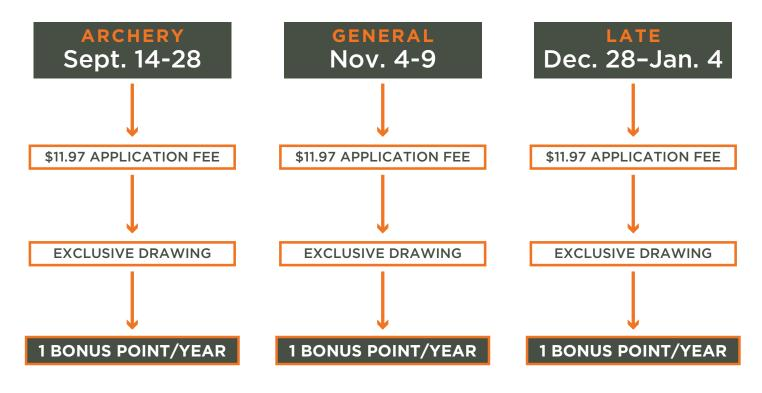
	ARCHERY		GENERAL SEASON		LATE S			
	9/14-9/28		11/4-11/9		12/28	ZONE		
ZONE	BULL	cow	BULL	cow	BULL	COW	TOTALS	
2	0	0	3	3	1	2	9	
3	2	1	3	3	1	2	12	
4	2	1	3	2	1	2	11	
5	1	1	2	1	2	1	8	
6	0	0	2	1	1	1	5	
7	-	-	-	-	-	-	0	
8	0	0	2	1	1	1	5	
9	1	1	2	2	1	1	8	
10	2	1	3	4	2	2	14	
11	2	1	2	1	2	1	9	
12	3	3	4	12	3	7	32	
13	2	1	2	4	2	3	14	
14	1	1	2	4	2	3	13	
SEASON TOTALS	16	11	30	38	19	26	140	



APPLICATION PERIOD FEB. 1 - JULY 14, 2024

DRAWING SAT. JULY 27, 2024

PURCHASE INDIVIDUAL LICENSE APPLICATIONS:




OR APPLY TO ALL THREE TOGETHER FOR \$35.91

PLEASE NOTE:

Bonus points are season specific and reset to 0, if drawn for a specific season. Points for alternate seasons remain.

PENNSYLVANIA ELK LICENSES



ARCHERY								
AN	TLERED							
Allotted	Harvest	Alloted	Harvest					
18	17	18	17					

GENERAL								
	TLERED	ANTLERLESS						
Allotted	Harvest	Alloted	Harvest					
30	29	42	31					

LATE								
AN	TLERED							
Allotted	Harvest	Alloted	Harvest					
17	13	29	23					

FULL HARVEST REPORT

	Archery (Sep 16 - Sep 30)			General (Oct 30 - Nov 4)			Late (Dec 30 - Jan 6)						
Hunt Zone	Antlered		Antlerless				Antierless				Antlerless		Total Harvest
	Allotted	Harvest	Allotted	Harvest	Allotted	Harvest	Allotted	Harvest	Allotted	Harvest	Allotted	Harvest	
1	0	0	0	0	0	1	0	0	0	2	0	0	3
2	0	0	0	0	3	3	3	0	2	1	2	2	6
3	1	1	1	1	2	2	4	2	1	1	3	1	8
4	1	1	1	0	3	3	4	3	1	1	3	3	11
5	2	1	1	0	3	2	5	5	1	0	2	1	9
6	0	0	0	0	2	2	2	2	1	0	2	2	6
7	0	0	0	0	0	0	0	0	0	0	0	0	0
8	0	0	0	0	2	2	2	0	1	1	2	1	4
9	2	2	1	1	2	2	3	2	1	1	2	2	10
10	2	2	1	0	3	3	4	3	1	1	3	3	12
11	2	2	0	0	2	2	1	1	2	2	1	0	7
12	4	4	1	1	4	4	6	6	2	2	4	4	21
13	2	2	1	1	2	1	4	4	2	0	2	1	9
14	2	2	1	1	2	2	4	3	2	1	3	3	12
All	18	17	8	5	30	29	42	31	17	13	29	23	118



ELK HUNT ZONE DESCRIPTIONS

Elk hunt zones are described on the following pages. This information is based on current knowledge and may change prior to the elk season as additional information (elk movements and behavior) becomes available. Hunters are advised to secure written permission from private landowners prior to hunting.

Elk Hunt Zone 1

Boundary: From the intersection of U.S. 219 and U.S. 6 near Mt. Jewett, follow U.S. 6 to Rt. 155. Rt. 155 south to Rt. 120. Rt. 120 west to Rt. 255. Rt. 255 south to Cleveland St. near Byrnedale. Cleveland St. west to Byrnedale Rd. Byrnedale Rd. west to Gardner Hill Rd. Gardner Hill Rd. west to Clear Cut Rd. Clear Cut Rd. west to Boone Mountain Rd. Boone Mountain Rd. south across Rt. 153 to Fire Tower Rd. Fire Tower Rd. south to Sierra Heights Rd. Sierra Heights Rd. east to Kiehlmeier Rd. Kiehlmeier Rd. east to Mountain Run Rd. east to Rt. 255. Rt. 255 south to Bark Camp Rd. Bark Camp Rd. east to Rt. 153. Rt. 153 south to Four Mile Rd. Four Mile Rd. east to McGeorge Rd. McGeorge Rd. south to Goshen Rd. Goshen Rd. east to Rt. 970 at Shawville. Rt. 970 south to West Branch Susquehanna River, West Branch Susquehanna River east to Rt. 879 near Karthaus. Rt. 879 south to Rt. 144 near Moshannon. Rt. 144 east to Interstate 80 interchange near Snowshoe. Interstate 80 west to U.S. 219 near Dubois. U.S. 219 north to U.S. 6 near Mt. Jewett.

Elk Hunt Zone 2

Boundary: From St. Marys, take Rt. 120 east to SGL 14 boundary. SGL 14 boundary south to Dents Run Rd. Dents Run Rd. south to Porcupine Hollow Rd. Porcupine Hollow Rd. south to Winslow Hill Rd. Winslow Hill Rd. west, then south to Elk State Forest boundary. Elk State Forest boundary west to Front St. at Benezette. Front St. south to Rte 555. Rte. 555 west to Gray Hill Rd. Gray Hill Rd. west to Mt. Zion Rd. Mt. Zion Rd. west to Caledonia Rd. Caledonia Rd. north to Rt. 255 to Rt. 120 in St. Marys.

Elk Hunt Zone 3

Boundary: From the intersection of Rt. 120 and SGL 14 western boundary, take Rt. 120 east to Moore Hill Rd. Moore Hill Rd. south to Hicks Run Rd. Hicks Run Rd. south to East Hicks Run Rd. East Hicks Run Rd. south to Hicks Run Rd. Hicks Run Rd. south to Rt. 555. Rt. 555 west to Dents Run Rd. Dents Run Rd. north to SGL 14 boundary. SGL 14 boundary north to Rt. 120.

Elk Hunt Zone 4

Boundary: From intersection Rt. 120 and Moore Hill Rd., Rt. 120 east through Emporium. Rt. 120 south to Stillhouse Run Rd. below Emporium Country Club. Stillhouse Run Rd. east to Ridge Rd. Ridge Rd. south to Grove Hill Rd. Grove Hill Rd. to Rt. 120 near Huntley. Rt. 120 north to the Elk State Forest boundary. Elk State Forest boundary north and then south to Mason Hill Rd. (Castle Garden Rd.). Mason Hill Rd. south about 3.9 miles to Elk State Forest boundary south then west to Rt. 555 just east of Mix Run. Rt. 555 west to Hicks Run Rd. Hicks Run Rd. north to East Hicks Run Rd. East Hicks Run Rd. north to Hicks Run Rd. Hicks Run Rd. Noore Hill Rd. Noore Hill Rd. north to Rt. 120.

Elk Hunt Zone 5

Boundary: From the intersection of Rt. 255 and Caledonia Rd., then Caledonia Rd. southeast to Rt. 555. Rt. 555 east to Caledonia Pike. Caledonia Pike south to McGeorge Rd. McGeorge Rd. south to Four Mile Rd. Four Mile Rd. west to Rt. 153. Rt. 153 north to Bark Camp Rd. Bark Camp Rd north to Rt. 255. Rt. 255 north to Mountain Run Rd. Mountain Run Rd. west to Kiehlmeier Rd. Kiehlmeier Rd. west to Sierra Heights Rd. Sierra Heights Rd. west to Fire Tower Rd. Fire Tower Rd. north across Rt. 153 to Boone Mountain Rd. Boone Mountain Rd. north to Clearcut Rd. Clearcut Rd. east to Gardner Hill Rd. Gardner Hill Rd. east to Byrnedale Rd. to Cleveland Rd. Cleveland Rd. east to Rt. 255 at Byrnedale. Rt. 255 north to intersection with Caledonia Rd.



ELK HUNT ZONE DESCRIPTIONS

Elk Hunt Zone 6

Boundary: From the intersection of Caledonia Rd. and Mount Zion Rd., then Mount Zion Rd. east to Gray Hill Rd. Gray Hill Rd. east to Rt. 555. Rt. 555 east to pipeline approximately one mile east of Summerson Rd. Pipeline south to Grant Trail Rd. Grant Trail Rd. south to Quehanna Highway. Quehanna Highway west to Jack Dent Rd. Jack Dent Rd. south to Medix Grade Rd. Medix Grade Rd. south to Shaggers Inn Rd. Shaggers Inn Rd. south to Caledonia Pike. Caledonia Pike north to Rt. 555. Rt. 555 west to Caledonia Rd. Caledonia Rd. north to the intersection with Mount Zion Rd.

Elk Hunt Zone 7

Boundary: From the intersection of Winslow Hill Rd. and Summerson Rd. south on Summerson Rd. to Rt. 555. Rt. 555 west to Front St. at Benezette. Front St. north to Elk State Forest boundary. Elk State Forest boundary east to Winslow Hill Rd. Winslow Hill Rd. north, then east to Summerson Rd.

Elk Hunt Zone 8

Boundary: From the intersection of Porcupine Rd. and Dents Run Rd., then Dents Run Rd. east to Rt. 555. Rt. 555 east to Elk State Forest boundary west of Mix Run. Elk State Forest boundary south to Red Run Rd. Red Run Rd. south to Quehanna Highway. Quehanna Highway west to Grant Trail Rd. Grant Trail Rd. north to pipeline. Pipeline north to Rt. 555. Rt. 555 west to Summerson Rd. Summerson Rd. north to Winslow Hill Rd. northeast to Porcupine Hollow Rd. Porcupine Hollow Rd. north to Dents Run Rd.

Elk Hunt Zone 9

Boundary: From the intersection of the Elk State Forest boundary and Rt. 120 near Big Run Trail. Rt. 120 south to pipeline approximately 1.5 miles south of Driftwood. Pipeline west to Elk State Forest boundary. Elk State Forest boundary west to Rt. 555. Rt. 555 east to Elk State Forest boundary just east of Mix Run. Elk State Forest boundary east to Mason Hill Rd. Mason Hill Rd. north about 3.9 miles to the Elk State Forest boundary. Elk State Forest boundary north to Rt. 120.

Elk Hunt Zone 10

Boundary: From the intersection of Rt. 155 and Park Rd., then Park Rd. north to Crooked Run Rd. Crooked Run Rd. east to Ridge Rd. Ridge Rd. south to Bailey Run Rd. Bailey Run Rd. south to Rt. 872. Rt. 872 east to Elk Lick Run Rd. Elk Lick Run Rd. east to Trout Run Rd. Trout Run Rd. south to Montour Rd. Montour Rd. south to Rt. 120. Rt. 120 east approximately 3.5 miles to powerline. Powerline south to Dutchman Rd. Dutchman Rd. west to Three Runs Rd. Three Runs Rd. to Quehanna Highway. Quehanna Highway south to powerline. Powerline south to Caledonia Pike. Caledonia Pike west to Merrill Rd. Merrill Rd. north to Ardell Rd. Ardell Rd. north to Quehanna Highway. Quehanna Highway east to Red Run Rd. Red Run Rd. north to Elk State Forest boundary. Elk State Forest boundary east to pipeline. Pipeline north to Rt. 120. Rt. 120. Rt. 120 north to Grove Hill Rd. Grove

Hill Rd. north to to Ridge Rd. Ridge Rd. north to Stillhouse Rd. Stillhouse Rd. west to Rt. 120. Rt. 120 north to Rt. 155. Rt. 155 north to Park Rd.

Elk Hunt Zone 11

Boundary: From the intersection of Quehanna Highway and Ardell Rd., then Ardell Rd. south to Merrill Rd. Merrill Rd. south to Caledonia Pike. Cross Caledonia Pike to Billotte Rd. Billotte Rd. south to Buck Run Rd. Buck Run Rd. south to Rt. 879. Rt. 879 south to Deer Creek Rd. at Coudley. Deer Creek Rd. south to West Branch Susquehanna River. West Branch Susquehanna River west to Rt. 970 at Shawville. Rt. 970 north to Rt. 879. to Goshen Rd. Goshen Rd. west to McGeorge Rd. at Goshen. McGeorge Rd. north to Caledonia Pike. Caledonia Pike east to Shaggers Inn Rd. Shaggers Inn Rd. north to Medix Grade Rd. Medix Grade Rd. west to Jack Dent Rd. Jack Dent Rd. north to Quehanna Highway. Quehanna Highway to Ardell Rd.



ELK HUNT ZONE DESCRIPTIONS

Elk Hunt Zone 12

Boundary: From the intersection of powerline and Sinnemahoning Creek, take Sinnemahoning Creek east to West Branch Susquehanna River. West Branch Susquehanna River west to Deer Creek Rd. Deer Creek Rd. north to Rt. 879 at Coudley. Rt. 879 north to Buck Run Rd. Buck Run Rd. north to Billotte Rd. Billotte Rd. north to Caledonia Pike. Caledonia Pike east to powerline. Powerline northeast to Quehanna Highway. Quehannia Highway west to Three Runs Rd. Three Runs Rd. north Dutchman Rd. Dutchman Road east to powerline. Powerline north to Sinnemahoning Creek.

Elk Hunt Zone 13

Boundary: From the Birch St. bridge over the West Branch of the Susquehanna River in Renovo, take Susquehanna Ave in South Renovo west to 1st St. 1st St. south to Rt. 144. Take Rt. 144 (Ridge Rd.) south to Beech Creek Rd. Beech Creek Rd. south to Martins Grove Rd. Martins Grove Rd to Falls Rd. Left on Falls Rd a short distance to the intersection of Monument Orviston Rd. East on Monument Orviston Rd. to the intersection of Rt. 150. Take Rt. 150 west to Marsh Creek Rd. Left on Marsh Creek Rd. to Little Marsh Creek Rd. Continue on Little Marsh Creek Rd. to Interstate 80. Interstate 80 west to the Interstate 80 interchange near Snowshoe. Interstate 80 to Rt. 144. Rt. 144 west to Moshannon then continue on Rt. 144 to the intersection of Rt. 879. Rt. 879 north to the West Branch of the Susquehanna River near Karthaus. Northward along the West Branch of the Susquehanna River to the starting point at the bridge in Renovo.

Elk Hunt Zone 14

Boundary: From the intersection of Rte. 120 and Montour Rd. North on Montour Rd. to Trout Run Rd. Trout Run Rd. north to Elk Lick Rd., then west to Rte. 872. Rte. 872 west to Baily Run Rd., then west to Ridge Rd. Ridge Rd. north-west to Portage Rd. Portage Rd. north-east to Rte. 872, then east to First Fork Rd. First Fork Rd. north-east to Sayers Hill Rd. Sayers Hill Rd. north to Black Hole Rd. then north to Rte. 44. Rte. 44 south to Hyner Mountain Rd. Hyner Mountain Rd. west to Hyner Run Rd. Hyner Run Rd. west to Rte. 120 then west to Rte. 144. Rte. 144 south to the intersection of the West Branch Susquehanna River at Renovo. West Branch Susquehanna River west to Sinnemahoning Creek. Sinnemahoning Creek west to powerline crossing. Powerline north to Rte. 120. Rte. 120 west to Montour Rd.

